Sustainable Development of Heritage Areas:

Towards Cyber-Physical Systems Integration in Extant Heritage Buildings and Planning Conservation

https://doi.org/10.3991/ijes.v5i1.6623

Laila Khodeir British University in Egypt, Cairo, Egypt Ain Shams University, Cairo, Egypt laila.khodeir@bue.edu.eg

Hebatallah Soliman Ain Shams University, Cairo, Egypt soliman.heba@hotmail.com

Abstract—Although architectural heritage reflects the evolution of human civilization throughout history, nevertheless, civilized and social changes of heritage areas in many countries led to their degradation. Historical building management and planning conservation raise two important issues: the restoration and improvement of historical areas features and adopting a framework of sustainable development in heritage regions. Recently a number of processes have arose to aid in the aforementioned problems, namely the heritage building information modelling (HBIM) and the cyber-physical systems approach (CPS), where the latter is believed to achieve great potentials hereby integrating virtual models and physical construction and enabling bidirectional coordination. Since HBIM has recently been investigated through a number of recent research and application, the aim of this paper is to explore the potentials offered by the CPS, to move from 3D content model to bi-dimensional coordination for achieving efficient management of built heritage. To tackle the objective of this paper, firstly, a review of the BIM use in the field of cultural heritage was undergone, Secondly, reporting the existing BIM/HBIM platforms, analyzing cyber-physical systems integration in extant heritage buildings and in planning conservation were performed. Results of this paper took the form of detailed comparative analysis between both CPS and HBIM, which could guide decision makers working in the field of heritage buildings management, in addition to shedding light on the main potentials of the emerging CPS.

Keywords— Cyber-Physical Systems (CPS), Heritage Buildings Management, Heritage Building Information Modelling (HBIM), Sustainable Development.

1 Introduction

Although architectural heritage reflects the evolution of human civilization throughout history, nevertheless, civilized and social changes of heritage areas in many countries led to severe degradation of such areas. There are many interpretations in the development of heritage buildings and planning; however, there is deterioration in those areas as a result of non-sustainable development and non-specified ranges for the framework development planning.

The approach of Historical building management and planning conservation raises two important issues: the restoration and improvement of historical areas features and adopting a framework of sustainable development in heritage regions. Recently a number of processes have arose to aid in the aforementioned problems, namely the heritage building information modelling (HBIM) and the cyber-physical systems approach (CPS). On one hand, HBIM (Historic Building Information Modeling), a plug-in for Building information modeling (BIM) [1], was introduced as a process for modeling historic structures from laser scan and photogrammetric data [2]. Thus HBIM is specially tailored to the application on heritage buildings and on the longterm management of the built environment [3]. On the other hand, employing the "cyber-physical systems" approach achieves more potential by integrating virtual models and physical construction, enabling bidirectional coordination [4]. This will serve as a digital archive to help in conserving the heritage buildings and to test future development proposals within the context of these historic buildings.

The present study contributes to the body of knowledge by exploring the cyberphysical systems (CPS) approach to innovatively integrate Heritage building information modeling (HBIM) and physical construction. The aim of this paper is thus to explore the potentials offered by the CPS, to move from 3D content model to bidimensional coordination for achieving efficient management of built heritage.

The structure of this paper consists of four sections relating to the comparison of cyber-physical systems and BIM, illustrating the possibility to move from a 3D content model to a bi-dimensional coordination for conservation and management of built heritage. The first section introduces the needs of built heritage conservation and management. The second section briefly follows a history of the BIM use in the field of cultural heritage, reporting the existing BIM/HBIM platforms, in order to obtain a 3D representation of extant heritage buildings and planning. The third section contains a summary of analyzing cyber-physical systems integration in extant heritage buildings conservation. Finally, a comparative analysis is being intended between both CPS and HBIM that could guide decision makers working in the field of heritage buildings management.

2 Management and Conservation of Built Heritage

In the field of conservation of heritage buildings, a method linked to documentation and management of historical buildings is required to carry out regular maintenance. In the last decade, many traditional surveying methods have been used to rec-

ord and represent such buildings [5]. Conservation of built heritage is progressively linked to the regular maintenance of buildings, defining the heritage building management as a real necessity. In this view, it is necessary to have a tool that allows to collect, compare, share and manage all the data available concerning the state of conservation of the buildings (surveys, drawings, thematic and historical contents), and where to add future information about maintenance or restoration activities [6].

For historical conservation, digital archive of high quality three-dimensional models would give improvement in the restoration science field. This virtual approach took advantage of the expansion and long-term saving, where cultural heritage needs these data for sustainable monitoring. In particular, the heritages in real environment are irreversibly damaged by environmental disaster or atmospheric damages, which high accuracy 3D scanning could instantly detect. These data of monitoring are the fundamental knowledge for heritage building management. Where the 3D documentation archives the spatial data of cultural heritage in the form of as-built and spatial data. This data include columns, beams, walls, roof and more other geometrical shape, texture and color. Digital archives thus can be used as reference for monitoring and restoration of cultural heritages [7].

The Jing-Tong train station, shown in "Fig. 1", is an example of historical buildings digital archive, where the model was defined through the point clouds from survey stations and its 3D data registered for as-built and environmental drawing documentation, as shown in "Fig. 2".



Fig. 1. Point clouds of Jing-Tong Train Station (Source: H.Cheng et al. 2015)

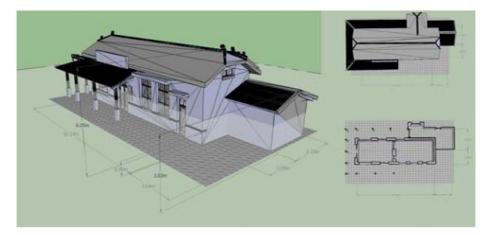


Fig. 2. 3D Documentation (Jing-Tong Train Station) (Source: H.Cheng et al. 2015)

3 The Use of Building Information Modelling in the Field of Cultural Heritage

In order to improve the framework for 3D modeling, an accurate virtual model of a historic building is digitally constructed, using BIM (Building Information Modeling), where the building is being maintained through its entire lifecycle, including demolition This integration of heritage recording and BIM is now a method to document and manage historic buildings, in which parametric objects are built, taking into account historical data, and layered-in plug-in libraries representing building components [8], [9].

Lately, many developments in the BIM field have been established, where the developed technology and methods challenged the cultural heritage community in the documentation framework. BIM has been a growing development within the past decade in the field of cultural heritage documentation, paving the way towards a future in the virtually built environment. In addition, BIM can also enhance the application of sustainable retrofitting of such buildings in particular, as HBIM provides review of the building's exterior and interior, and it also eases the availability to survey renovations and changes that either took place through different time periods or changes that will take place upon applying sustainable retrofit [10].

3.1 The Process of Heritage Building Information System

The HBIM process involves a reverse engineering solution whereby parametric objects representing architectural elements are mapped onto laser scan or photogrammetric survey data. The HBIM process generally includes a number of phases, starting with collecting and processing of laser/image survey data, identifying historic details from architectural pattern books, building parametric historic components/objects and finally correlation and mapping of parametric objects onto scan data and the final production of engineering survey drawings and documentation, (Murphy, M., 2013).

Creating an as-built BIM is considered the first step of applying the HBIM process. It includes a number of steps as follows:

- 1. Data collection: in which dense point measurements of the facility are collected using laser scans taken from key locations throughout the facility. The product of the laser scan takes the form of a point cloud that represents the coordinates of the scanned building.
- 2. Data processing: through this phase of the HBIM process, the sets of point measurements (point clouds) from the collected scans are filtered to remove artefacts and combine into a single point cloud or surface representation in a *common coordinate system*. This system is then textured from image data to create a virtual 3D model. Data processing includes surface meshing, texturing the point cloud, orthoimage and digital photo modelling processing separate to laser scan data [11].
- 3. Geometric modeling: in which the low-level point cloud or surface representation is transformed into a *semantically rich BIM*. The modeling of a BIM involves three tasks: modeling the geometrical form of each element, assigning object category and materials to each element and finally establishing relationship between building elements.
 - Modeling the geometrical form: this process constructs simplified representations of the 3D building elements. In general, this process includes modeling of surfaces (planar surfaces, curved surfaces and extrusions), modeling volumes and modeling complex structures, like windows, doors and ornaments.
 - Representation of Knowledge: there are several techniques that are implemented for the modeling and recognition. In general, the as-built BIM model includes the representation of knowledge about the building objects shape, identities of the objects and their relationships. Regarding knowledge about the objects shape, shape representation could be either explicit, implicit, or parametric, non-parametric or global vs. local. This type of knowledge representation is extremely vital in creating a BIM model, as it provides contextual information to assist in object recognition [12].
 - Relationship modeling: this included establishing relationships between objects of the BIM model. The representation of knowledge about relationship among different objects, includes three different categories of spacial relationships: aggregation, topological, and directional relationships.

4 Introducing Cyber-Physical Systems (CPS)

A number of researchers including ([13];[14];[15]; [16]) have attempted to link virtual models and the physical construction using different data acquisition technologies (e.g. digital cameras, laser scanners, radio frequency identification tags). However, the existing approaches do not offer opportunities for two-way integration or communication between the virtual models and the physical construction. This two-way integration/communication is important for enhancing feedback or controlling

the constructed facility. To maintain bi-directional coordination, computational resources are required to tightly integrate the virtual models and the physical construction, such that changes in one environment are automatically reflected in the other. This is termed a cyber-physical systems approach [17].

Cyber-physical systems approach has long been adopted in information systems research, and in other industry sectors. A number of authors have defined the term in different ways, Table.1, summarizes different definitions of CPS that have been introduced by authors through extant literature, from 2006 to 2013.

Literature Source	Author	Year	Definition
"Cyber-physical systems - are computing foundations adequate?."	Lee, E. A.	2006	Cyber-Physical Systems are integrations of computation with physical processes [18].
"The simplex reference model: Limiting fault- propagation due to unreliable components in cyber-physical system architectures."	Crenshaw, T. L., Gunter, E., Robinson, C. L., Sha, L., and Kumar, P. R.	2007	Cyber-Physical Systems are networked, component- based, real-time systems that control and monitor the physical world [19].
"Cyber Physical Systems: Design Challenges."	Lee, E. A.	2008	Cyber-physical systems are dynamic systems that integrate physical processes with computation, often in feedback loops, where physical processes affect computa- tions and vice-versa [20].
"Towards Linking Virtual Models with Physical Objects in Construction using RFID - Review of Ontologies."	Sørensen K. B., Chris- tiansson P., Svidt K., Jacobsen K., Simoni T.	2008	Integrating virtual models with the physi- cal components on the job site offers opportunities for improving information handling, thus enhancing access to real- time information or communication be- tween the design and construction team [21].
"Cyber-physical systems: The next computing revolu- tion."	Rajkumar, R., Insup, L., Lui, S., and Stankovic, J.	2010	Cyber-physical systems are physical and engineered systems whose operations are monitored, coordinated, controlled and integrated by a computing and communi- cation core [22].
"Tru-Alarm: Trustworthiness Analysis of Sensor Networks in Cyber-Physical System."	Tang, L., Yu, X., Kim, S., Han, J., Hung, C., and Peng, W.	2010	A Cyber-Physical System are systems that integrate physical devices (e.g., sensors, cameras) with cyber (or informational) components to form a situation-integrated analytical system that responds intelligent- ly to dynamic changes of the real-world scenarios [23].
"Systems integration and collaboration in architecture, engineering, construction, and facilities management: A review."	Shen, W., Hao, Q., Mak, H., Neelamkavil, J., Xie, H., and Dickin- son, J.	2010	Systems integration has been identified as one of the key approaches to help the construction industry to improve its productivity and efficiency [24].
"From wireless sensor net- works towards cyber-physical systems."	Wu, F. J., Kao, Y., andTseng, Y.	2011	Cyber-physical systems bridge the cyber world (e.g. Information, communication and intelligence) to the physical world

Table 1. Definitions of The Term Cyber-physical Systems

			through the use of sensors [25].
"Towards cyber-physical systems integration in con- struction."	A. Akanmu	2012	Cyber-physical systems approach can be defined as a tight integration and coordi- nation between virtual models and the physical construction/constructed facility, to enable bi-directional coordination.
"An RTLS-based approach to cyber-physical systems integration in design and construction."	A. Akanmu, C. Anum- ba, J. Messner	2012	Presented an approach to facilitate bidirec- tional coordination between physical construction components and their virtual models [26].
"Scenarios for cyber-physical systems integration in con- struction."	A. Akanmu, C. Anum- ba, J. Messner	2013	Described the role of the cyber-physical systems approach in improving the con- struction project delivery process through enhancing bi-directional coordination between virtual models and the physical construction.

Based on reviewing different definitions and authors' contributions towards the evolution of CPS, "Fig. 3," shows a concluded timeline for the different phases of the evolution of the CPS, which would help in the analogy and comparison between this approach and the HBIM process later on .

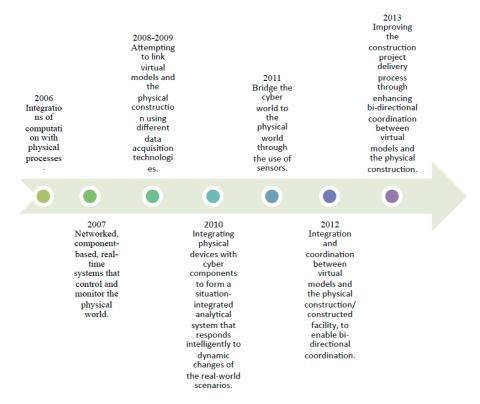
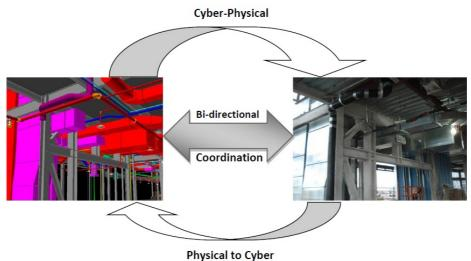


Fig. 3. A timeline for the evolution of the Cyber Physical Systems (Source: Authors, based on extant literature)

4.1 The Process of the Cyber Physical System

A cyber-physical systems approach consists of two-way integration, shown in Fig.4, the physical to cyber-bridge and the cyber to physical bridge. The physical to Cyber Bridge is the sensing process, which involves using sensors to acquire information about physical components or phenomena (A. Akanmu ,2012).



Filysical to Cyber

Fig. 4. Two-way Integration of Cyber-Physical Systems (Source: A. Akanmu ,2012)

In construction, this process includes enabling active monitoring and control of construction activities. When building components are erected on site, the corresponding virtual model is updated to reflect the changed status of the component. Conversely, when changes are made to the virtual models, appropriate updates can be automatically sent to the relevant physical components in real time.

Virtual models have long proved their worth in construction industry as a means of visualizing the construction process. These models contain virtual representations of building components which can be linked to the corresponding physical components on the construction site and in the constructed facility. As a facility moves through the life cycle from planning to design to construction and to facility management, changes in the status of physical components can be automatically updated in the virtual representations of the building components and this provides another integrated database of relevant information that can be used by the project team during the construction and post construction phases of the constructed facility. Integrating virtual models with the physical components on the job site offers opportunities for improving information handling, thus enhancing access to real-time information or communication between the design and construction team (Sorensen et al. 2008).

5 Findings: Comparative Analysis Between Cyber-Physical Systems and HBIM

Findings of this paper took the form of a detailed comparative analysis between HBIM and CPS. The comparative analysis was mainly based on the review of extant literature discussing both HBIM and CPS in the recent years. Table.2, shows the main points of comparison.

Points of compar- ison	CPS (Cyber-Physical System)	HBIM (Heritage Building Information Modelling)		
Definition:	Two-way integration or communication between the virtual models and the physical construction (A. Akanmu et al., 2013).	HBIM (Historic Building Information Mod- elling), a plug-in for Building information modelling (BIM), is defined as a process for modelling historic structures from laser scan and photogrammetric data(Laila M. Khodeir et al. 2016)		
Aim:	Link virtual models and the physical construction using different data acquisi- tion technologies (e.g. digital cameras, laser scanners, radio frequency identifi- cation tags), combining various model- ing methods to address systemic proper- ties like safety, stability, efficiency, security, and others (Sorensen et al. 2009).	HBIM is specially tailored to the application on heritage buildings The HBIM thus plays an important role in achieving conservation of heritage buildings, thus it automatically produces full engineering drawings for the conservation of historic structure and envi- ronments, including 3D documentation, orthographic projections, sections, details and schedules, [27], [28].		
Computational Resources:	These models contain virtual representa- tions of building components which can be linked to the corresponding physical components on the construction site and in the constructed facility.	Integrates a three-dimensionalvisual model of construction projects and digitaldata of various fields with properties into a file or a database [29].		
Consistency Between The Virtual Model And Physical Construction:	Maintaining consistency between the virtual model and physical construction components (through bi-directional coordination of information between both representations) offers considerable scope for new tracking and communica- tion mechanisms in project control	Does not provide opportunity for providing feedback or control of construction activi- ties; specifically, there are still little or no mechanisms for ensuring bi-directional coordination between the virtual models and the physical construction.		
Communication Between Design Team And Field Personnel:	Better communication between the design team and the field personnel in the design-build delivery method(A. Akanmu, 2012).	Allows project designers, project managers, construction units, owners, and clients to view the design through a three-dimensional visual model and to obtain relevant digital data of the project.		
Design Changes:	Changes are shared accurately, consist- ently and in a timely manner between the project team members and the con- struction site so as to reduce risks such as time and cost overruns(A. Akanmu et al., 2013).	Parametric models are related to data col- lected in a database and every change of a parameter causes a change in the shape of the elements [30], [31].		
Tracking And Control Of Build- ing Components:	Enhance the ability to identify and control each fixture, thus offering the potential to improve facilities manage-	A lost opportunity for the use of sensors and other embedded instrumentation to control the construction process/constructed facili-		

Table 2. Comparison between Cyber-Physical Systems and HBIM

	ment and energy management(A. Akanmu et al., 2013).	ty(A. Akanmu et al., 2013).
Changes In Site Conditions:	These changes are documented in the virtual model for 'as-built' documenta- tion, which is vital for the operation and maintenance of the building facility(A. Akanmu et al., 2013).	Requires that the contractors raise change orders if there is a change in the scope of work, design or conditions on site before the change is implemented(A. Akanmu, 2012).
Temporal Condi- tions Required For Constructability:	Have access to real time information from the jobsite, by flagging and em- bedding information in the virtual com- ponents, thereby enhancing reduction in project cost and schedule.	During the pre-construction phase, certain temporal conditions required for construc- tion may not be accurately predicted.
Capturing Chang- es in Real-time:	Enables formal capture of changes made late in design or in the field.	Needs further integration of new systems for real-time project information management.
Facility Changes Through Life Cycle:	Through the life cycle from planning to design to construction and to facility management, changes in the status of physical components can be automati- cally updated in the virtual representa- tions of the building components(A. Akanmu et al., 2013).	BIM can be used throughout a building's life.(Motamedi and Hammad ,2009).
As-built Docu- mentation:	Accurate documentation of the as-built condition.	As-built models are presently manually updated after construction and as such are prone to errors as not all the changes are adequately captured.
Preventive Maintenance:	Useful for preventative maintenance. This approach has demonstrated poten- tial for enabling tracking and identifica- tion of components within the model(A. Akanmu, 2012).	Information about building mechanical equipment stored in BIM models is valuable in creating the database needed for ongoing preventive maintenance.
Potential Applica- tions:	Building enclosure tracking, and the tracking of other components (such as window blinds, electrical components, and heating, ventilation and air- conditioning (HVAC) components (A. Akanmu, 2012).	Heritage building modelling, retrofitting , rehabilitation, renovation of existing heritage buildings.

6 Conclusions

The aim of this paper was to explore the potentials offered by the cyber-physical systems to move from 3D content model to bi-dimensional coordination for achieving efficient built heritage management. Based on the discussion and findings of this paper the authors were able to extract the main potentials of cyber-physical systems as follows:

- Being more distributed, autonomous, and embedded in physical world.
- Being software-controlled and specified by the ability to interact with complex physical Facilities.
- Offering accurate documentation of the as-built condition.
- Useful for preventative maintenance applications.
- Enhancing real-time construction consistency.

- Accessibility to design model updates in real-time, which can help project managers make informed decisions.
- Enabling improvements in progress monitoring, construction process control, asbuilt documentation and sustainable building practices.
- Offering better communication between the design team and the field personnel in the design-build delivery method

Moreover, the authors undergone a detailed comparative analysis between both CPS and HBIM, which could guide decision makers working in the field of heritage buildings management. This analysis showed that HBIM plays an important role in achieving conservation of heritage buildings producing full engineering drawings for the conservation of historic structure and environments. The analysis also proved uncovered the main difference between HBIM and CPS, where the later offers more potential by integrating virtual models and physical construction; achieving bidimensional coordination, enabling better communication between the design and in site teams with accurate documentation of the as-built condition.

However convergence is increasingly prevalent for both processes, as for maintaining consistency between the virtual model and physical construction components, enabling preventative maintenance throughout the life cycle of the facility and finally the require of many potential applications in building enclosure and components.

Hereby, the paper has partially fulfilled its aims by exploring the potentials offered by the CPS, since the topic is still newly highlighted and needs further investigation on real case studies and further research. Also the paper recommends that further research should take place on the return on investment of both HBIM and CPS, especially when applied on management of built heritage in developing countries which lacks enough funds and expertise for such noble purpose. The leading developed countries could give an anchor to such countries with poor financial resources to achieve efficient management of their scarce heritage, while exploring the application of such innovative processes in different contexts in the meanwhile.

7 References

- Laila M. Khodeir, DaliaAly b, ShaimaaTarek, (2016), Integrating HBIM (Heritage Building Information Modeling) Tools in the Application of Sustainable Retrofitting of Heritage Buildings in Egypt, Improving Sustainability Concept in Developing Countries, by Elsevier, www.sciencedirect.com
- [2] Murphy M, Mcgovern E, Pavia S.,(2013), Historic Building Information Modelling Adding intelligence to laser and image based surveys of European classical architecture, ISPRS Journal of Photogrammetry and Remote Sensing, Ireland; vol.76, pp. 89-102. https://doi.org/10.1016/j.isprsjprs.2012.11.006
- [3] Dore C, Murphy M., (2012), Integration of Historic Building Information Modeling and 3D GIS for Recording and Managing Cultural Heritage Sites, 18th International Conference on Virtual Systems and Multimedia: "Virtual Systems in the Information Society"; Milan, Italy, pp. 369-376. <u>https://doi.org/10.1109/VSMM.2012.6365947</u>

- [4] A. Akanmu, C. Anumba, J. Messner,(2013), Scenarios for cyber-physical systems integration in construction. Journal of Information Technology in Construction (ITcon), Vol. 18, pg. 240 - 260, http://www.itcon.org
- [5] N.A. Megahed, (2015), Towards a theoretical framework for HBIM approach in historic preservation and management, International Journal of Architectural Research, Archnet-IJAR, Volume 9 - Issue 3 - (130-147)
- [6] D. Oreni, (2013), From 3D Content Models to HBIM for Conservation and Management of Built Heritage, ICCSA 2013, Part IV, LNCS 7974, pp. 344–357, 2013.
- [7] H.Cheng , W. Yang , Y.Yen, (2015), BIM applied in historical building documentation and refurbishing, The International Archives of the Photogrammetry, Remote Sensing and Spatial Information Sciences, Volume XL-5/W7, 25th International CIPA Symposium 2015, Taipei, Taiwan
- [8] Dore, C., & Murphy, M. (2012). Integration of HBIM and 3D GIS for Digital Heritage Modelling, Digital Documentation, Edinburgh, Scotland.
- [9] Volk, R., Stengel, J., & Schultmann, F. (2014). Building Information Modeling (BIM) for Existing Buildings — Literature Review and Future Needs. Automation in Construction, 38, 109–127. <u>https://doi.org/10.1016/j.autcon.2013.10.023</u>
- [10] S. Logothetis, A. Delinasiou, E. Stylianidis, (2015), Building Information Modelling For Cultural Heritage: A Review, ISPRS Annals of the Photogrammetry, Remote Sensing and Spatial Information Sciences, Volume II-5/W3, 2015, 25th International CIPA Symposium 2015, Taipei, Taiwan
- [11] Pingbo Tang, Daniel Huber, et al., (2010), Automatic reconstruction of as-built building information models from laser scanned point clouds: A review of related techniques, Automation in Construction, Vol.19, pp. 829-843. <u>https://doi.org/10.1016/j.autcon.2010.</u> 06.007
- [12] A. Nuchter, J. Hetzberg, (2008), towards semantic mobile robots, Journal of Robotics and Autonomous systems (RAS) 56 (11), pp. 915-926.
- [13] Chin, S., Yoon, S., Choi, C., and Cho, C. (2008). RFID+4D CAD for progress management of structural steel works in high-rise buildings, J. of Comput. in Civil Engineering 22(2), 74–89. <u>https://doi.org/10.1061/(ASCE)0887-3801(2008)22:2(74)</u>
- [14] Golparvar-Fard, M., Sarvarese, S., and Pena-Mora, F. (2009). "Interactive Visual Construction Progress Monitoring with D4AR — 4D Augmented Reality — Models, Building a Sustainable Future." Proceedings of the 2009 Construction Research Congress, 41-50. <u>https://doi.org/10.1061/41020(339)5</u>
- [15] Motamedi, A., and Hammad, A. (2009). "Lifecycle management of facilities components using radio frequency identification and building information model." ITcon, Vol. 14, Special Issue Next Generation Construction IT: Technology Foresight, Future Studies, Roadmapping, and Scenario Planning, 238-262.
- [16] Sørensen, K. B., Christiansson, P., Svidt, K., Jacobsen, K., and Simoni, T. (2010). "Ontologies to support RFID based link between virtual models and construction components." Computer-Aided Civil and Infrastructure Engineering, 25(4), 285-302. <u>https://doi.org/10.1111/j.1467-8667.2009.00638.x</u>
- [17] A. Akanmu, (2012), Towards Cyber-Physical Systems Integration In Construction, The Pennsylvania State University, The Graduate School, College of Engineering, PhD.
- [18] Lee, E. A. (2006). "Cyber-physical systems are computing foundations adequate?." Position Paper for NSF Workshop On Cyber-Physical Systems: Research Motivation, Techniques and Roadmap.
- [19] Crenshaw, T. L., Gunter, E., Robinson, C. L., Sha, L., and Kumar, P. R. (2007). "The simplex reference model: Limiting fault-propagation due to unreliable components in cyber-

physical system architectures." in RTSS '07: Proceedings of the 28th IEEE International Real-Time Systems Symposium, Washington, DC, USA: IEEE Computer Society, 400–412.

- [20] Lee, E.A. (2008). "Cyber Physical Systems: Design Challenges." in International Symposium on Object/Component/Service-Oriented Real-Time Distributed Computing (ISORC). <u>https://doi.org/10.1109/ISORC.2008.25</u>
- [21] Sørensen K. B., Christiansson P., Svidt K., Jacobsen K., Simoni T. (2008). "Towards Linking Virtual Models with Physical Objects in Construction using RFID - Review of Ontologies." Proceedings of the CIB-W78 25th International Conference on Information Technology in Construction (Rischmoller L., editor). Santiago de Chile, 418-428.
- [22] Rajkumar, R., Insup, L., Lui, S. and Stankovic, J., (2010). "Cyber-physical systems: The next computing revolution." in Proc. ACM/IEEE Design Automation Conf. (DAC). <u>https://doi.org/10.1145/1837274.1837461</u>
- [23] Tang, L., Yu, X., Kim, S., Han, J., Hung, C., and Peng, W. (2010). "Tru-Alarm: Trustworthiness Analysis of Sensor Networks in Cyber-Physical System." In Proc. ICDM, 2010. <u>https://doi.org/10.1109/icdm.2010.63</u>
- [24] Shen, W., Hao, Q., Mak, H., Neelamkavil, J., Xie, H., and Dickinson, J. (2010). "Systems integration and collaboration in architecture, engineering, construction, and facilities management: A review." Advanced Engineering Informatics, 24, 196-207. https://doi.org/10.1016/j.aei.2009.09.001
- [25] Wu, F. J., Kao, Y. and Tseng, Y. (2011). "From wireless sensor networks towards cyberphysical systems." Pervasive and Mobile computing, 7(4), 397-413. https://doi.org/10.1016/j.pmcj.2011.03.003
- [26] Abiola A. Akanmu, Chimay J. Anumba and John I. Messner, (2012), An RTLS-Based Approach to Cyber-Physical Systems Integration in Design and Construction, International Journal of Distributed Sensor Networks, Volume 2012, Article ID 596845. https://doi.org/10.1155/2012/596845
- [27] Murphy, M., McGovern, E., Pavia ,S., (2013), Historic Building Information Modelling Adding intelligence to laser and image based surveys of European classical architecture, ISPRS Journal of Photogrammetry and Remote Sensing, vol.76,pp. 89-102 <u>https://doi.org/10.1016/j.isprsjprs.2012.11.006</u>
- [28] Dore, C., Murphy, M., (2012), Integration of Historic Building Information Modeling and 3D GIS for Recording and Managing Cultural Heritage Sites, 18th International Conference on Virtual Systems and Multimedia : "Virtual Systems in the Information Society", Milan, Italy, pp. 369-376. <u>https://doi.org/10.1109/VSMM.2012.6365947</u>
- [29] R. Quattrini , E. S. Malinverni , P. Clini , R. Nespeca and E.(2015) Orlietti ,From Tls To Hbim. High Quality Semantically-Aware 3d Modeling of Complex Architecture, The International Archives of the Photogrammetry, Remote Sensing and Spatial Information Sciences, Volume XL-5/W4, 3D Virtual Reconstruction and Visualization of Complex Architectures, 25-27, Avila, Spain
- [30] Boeykens, S., (2011). Using 3D Design software, BIM and game engins for architectural historical reconstruction. CAAD Futures, Liege, Belgium.
- [31] Boeykens, S., Himpe, C., Martens, B. (2012). A case study of using BIM in Historical Reconstruction - The Vinohrady synagogue in Prague. 30th International Conference on Education and research in Computing Aided Architectural Design in Europe, Prague, Czech Republic.

8 Authors

Dr. Laila Khodeir, is an associate professor of architecture. she earned her master's degree sustainable design in 2005. her phd, in the year 2010, addressed" facility and maintenance management. " she has been involved in teaching up-to-date courses in a variety or correlated disciplines; building services and sustainable design, building construction and management, project management and architecture design (laila.khodeir@bue.edu.eg).

Hebatallah Soliman (*1990, Germany) obtained her Bachelor degree from the Department of Architecture, Ain Shams University in 2013. She was assigned as a Teaching Assistant in the same faculty. Since 2014, she is researching on a long term case studies on sustainable development of heritage areas. Furthermore, her masters jury and thesis defense was held on 2nd November 2016 entitled "Sustainable Development of Heritage Areas (soliman.heba@hotmail.com).

Submitted 07 January 2017. Published as resubmitted by the authors 23 February 2017.